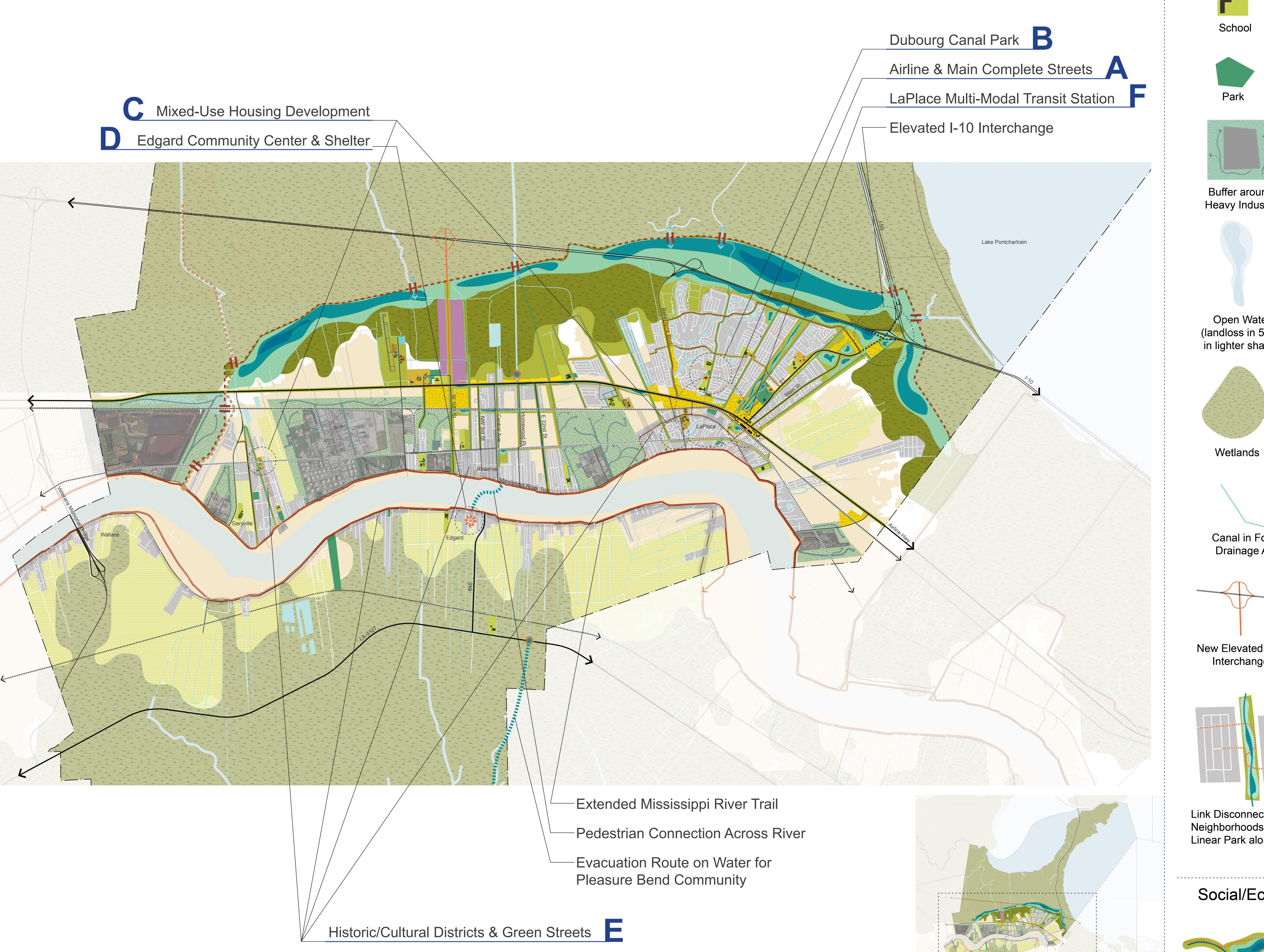
## ST JOHN THE BAPTIST PARISH 50-YEAR VISION





Management Feature

Civic Facility



Industrial Development








Retrofit Hardscape









**Community Center** 





Buffer around Heavy Industry











Future Levee with

Gates



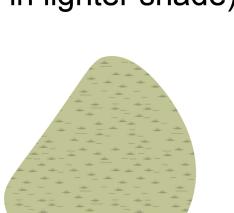
**Existing Federal** 

Levee

Future Levee

Retention

Open Water (landloss in 50-yr in lighter shade)





Protection for Water




CPRA\_Proposed **River Diversion** and Affected Area

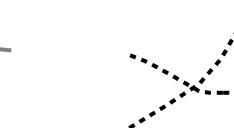


Canal in Forced Drainage Area



Improved Canal Area with Elevation with Recreational of 1 Meter or Higher Feature

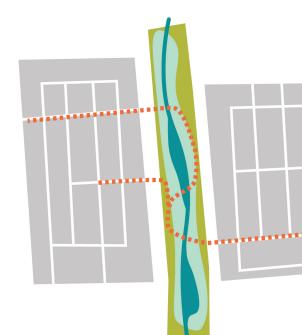







New Elevated I-10 Interchange

Elevated Roads Pedestrian/Bike Trail





Link Disconnected Neighborhoods with Shared Linear Park along Canals



Reduce Flooding by Creating Bioswales in Low Lying Areas along Roads and Railways for Stormwater Retention

## Social/Ecological Network

